

Fischbach Land Company 917 S Parsons Avenue Brandon, FL 33511 **813-540-1000**

Secluded Lithia 5-Acre Homesites, Lithia, FL High and Dry on Dead End Road!

FischbachLandCompany.com/LithiaHomesites

Reed Fischbach reed@fischbachlandcompany.com Melissa Raburn melissa@fischbachlandcompany.com



HIGHLY SOUGHT-AFTER LITHIA ACREAGE HOMESITES! This hidden area of Lithia boasts the spectacular country sunsets and charming rural feel, yet surprisingly close to the conveniences of town. High and dry, located on a small

road with custom estates, you won't find a more perfect place to build your dream home! 5+/- acres offers plenty of space for a sprawling home, spectacular outdoor space and your farm animals!

Property Type: Acreage Homesite

County: Hillsborough

Sale Price:

• Lot 1 - \$350,000

• Lot 3 - \$350,000

Acreage:

• Lot 1 - 5.5 Acres

Lot 3 - 4.6 Acres

Property Address: 0 Powerline Road, Lithia, FL 33547

Nearest Intersect on: Powerline Road and Polo Club Lane

Road Frontage:

• Lot 1: 285 +/- Feet on Powerline Road

Lot 3: Easement Access

Zoning: AR

Future Land Use: AR

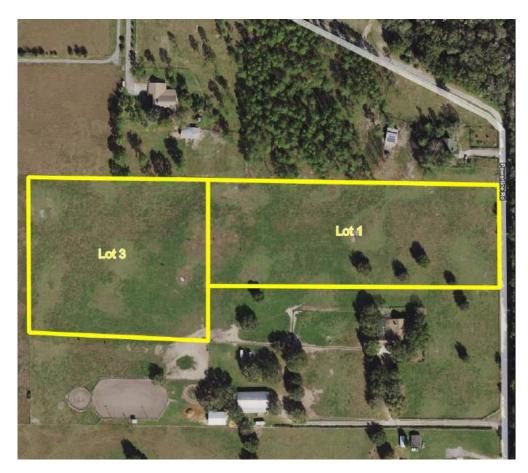
STR: 14-30-21

Property Uses: Deed-Restricted Residential Homesite

Schools:

• Elementary School: Pinecrest

Middle School: RandallHigh School: Newsome



High And Dry, Located on a Small Road with Custom Estates
Plenty of Space For a Sprawling Home, Spectacular Outdoor Space and Your Farm Animals!

©2022 Fischbach Land Company, All Rights Reserved Worldwide. Information provided on properties is as accurate as possible. Fischbach Land Company does not guarantee the accuracy thereof. All parties shall conduct their own due diligence, information research, and inspection of property and records to come to their own c









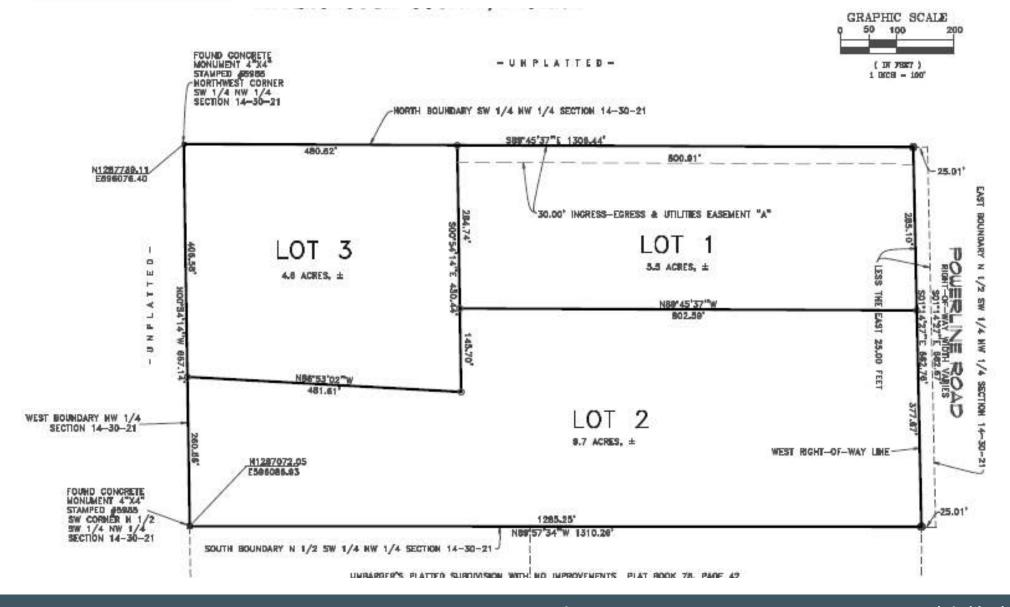


Fischbach Land Company 917 S Parsons Avenue Brandon, FL 33511 813-540-1000

FischbachLandCompany.com/LithiaHomesites

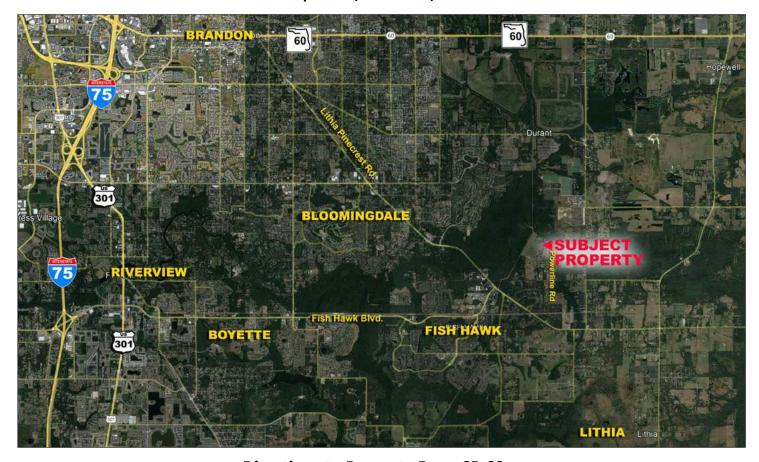


Plat





Near I-75, SR 60, Brandon, and Lithia



Directions to Property From SR 60:

- Head south on S County Road 39 (5.5 mi)
- Turn right onto Thompson Road (2.3 mi)
- Turn right onto Powerline Road (0.7 mi)
- Destination will be on your left